## WORLD REGIONAL GEOGRAPHY PLACE NAMES FOR MAP QUIZ ONE

Learn and be prepared to demonstrate the location of the following political and physical features for map quiz number one. Use the Geography Coloring book along with the maps provided, and the resources found on our course website (including blank maps and practice quizzes) to ensure that you are thoroughly prepared.

HINT: the best way to learn these places is to make connections with the other information learned in class rather than memorizing random places without knowing the reasons behind their importance.

POLITICAL FEATURES		
NORTH AMERICA	LATIN AMERICA	
All Canadian		
Provinces/Territories	Argentina	Lima
All of the United States	Belize	Tijuana
Anchorage	Bolivia	Caracas
Greenland	Brazil	Mexico City
Los Angeles	Chile	Rio De Janeiro
New York City	Columbia	Sao Paulo
Newfoundland Island	Costa Rica	Quito
Puerto Rico	Ecuador	San Salvador
Sacramento	El Salvador	Guatemala City
San Diego	Guatemala	Panama City
San Francisco	Guyana	Bogota
Vancouver Island	Honduras	Managua
Washington D.C.	Nicaragua	Buenos Aires
	Panama	Santiago
	Paraguay	San Jose (Costa Rica)
	Peru	Falkland Islands
	Suriname	Galapagos Isles
	Uruguay	Cuba
	Venezuela	
	French Guiana	

PHYSICAL FEATURES		
NORTH AMERICA		LATIN AMERICA
Aleutian Islands	Mojave desert	Andes Mountains
Appalachian Mountains	Mt. Whitney	Antarctic Circle
Bering Sea	Ohio River	Amazon River
Cali's Central Valley	Rio Grande River	Arctic Ocean
Colorado River	Sacramento River	Atlantic Ocean
Great Plains	Salton Sea	Galapagos islands
Great Salt Lake	San Joaquin River	Lake Titicaca
Gulf of Alaska	Sierra Nevada	Orinoco River
Gulf of California	Snake River	Pacific Ocean
Gulf of Mexico	St. Lawrence River	Pampas
Hawaiian Islands	Yukon River	Panama Canal
Hudson Bay	<b>Rocky Mountains</b>	Paraguay River
Lake Erie	Arctic Circle	Parana River
Lake Huron		Patagonia
Lake Michigan		Rio De la Plata
Lake Ontario		Tropic of Cancer
Lake Superior		Tropic of Capricorn
Mississippi River		Uruguay River
Missouri River		Yucatan Peninsula
		Atacama Desert

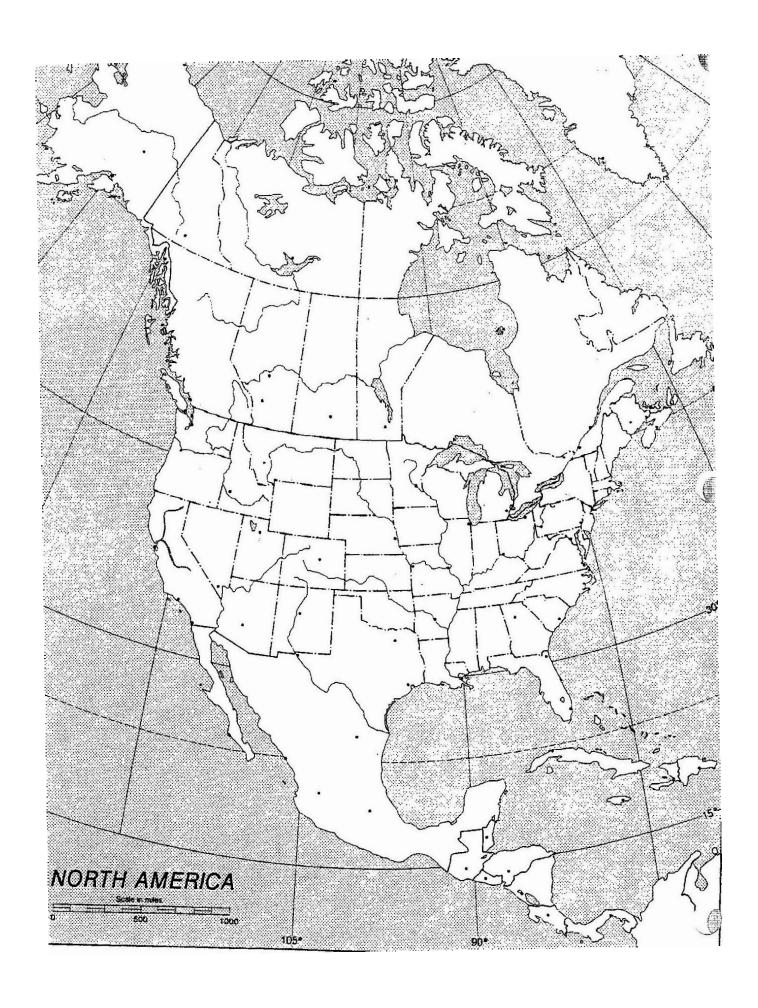
## THE GREATER WORLD

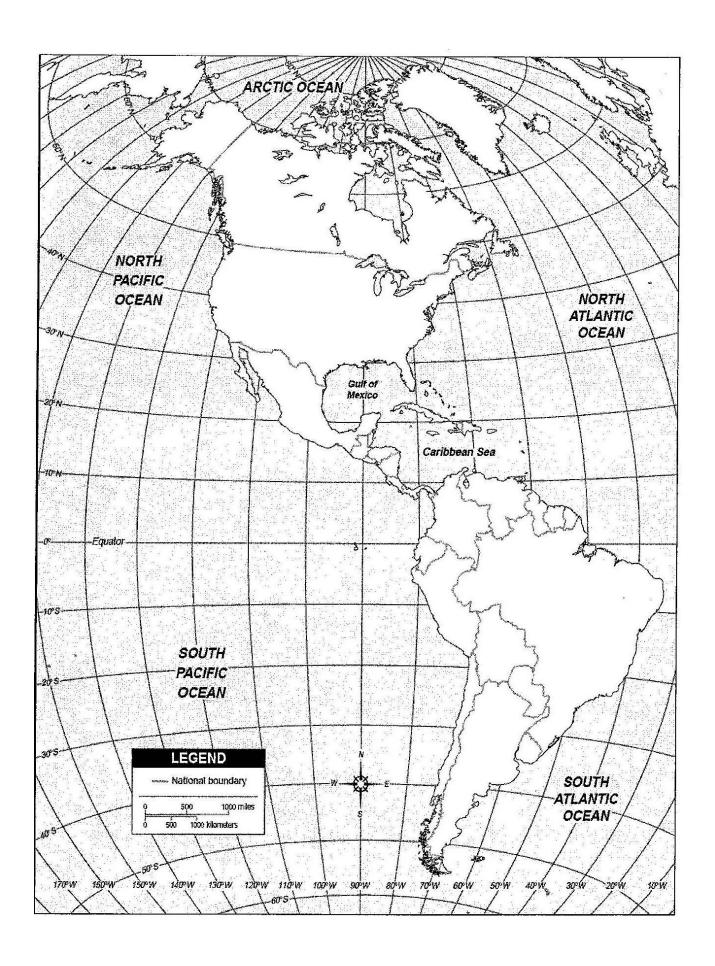
Antarctica	
Pacific Ocean	
Atlantic Ocean	
Arctic Ocean	
Indian Ocean	
Southern Ocean	

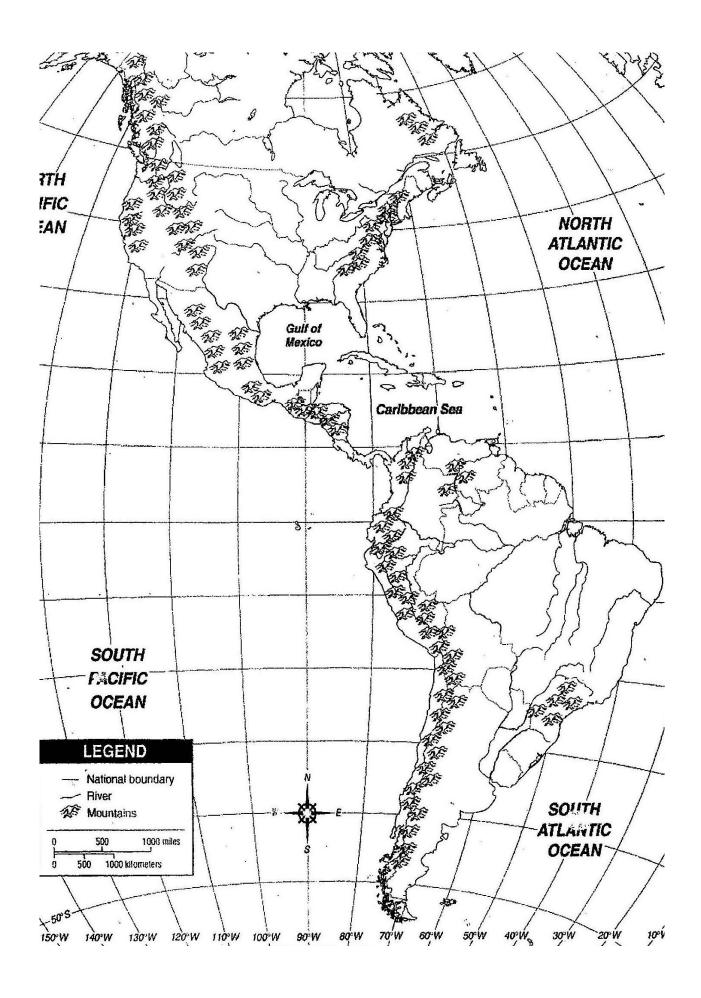
MAJOR REFERENCE LINES
Equator
North Pole
South Pole
Arctic Circle
Antarctic Circle
Tropic of Cancer
Tropic of Capricorn
Prime Meridian
International Dateline

## OUR WORLD REGIONS

North America
Latin America
Caribbean
Europe
Southwest Asia and North Africa
Sub-Saharan Africa
East Asia
South Asia
Central Asia
The Russian Domain
Australia and Oceania
Southeast Asia







Physical Map of the World

Figure 1.1